



SATURN TARGET WORKING TEAM

Rev 11b "Outbound" Segment Legacy Package

Segment Boundary: July 15, 2005 – July 18, 2005 – 2005-196T16:00 – 2005-199T00:00 (SCET)

Integration Began 10/08/2001
Segment Delivered to S12 Sequence 03/01/2002
Lead Integrator was Scott Edgington

Legacy Package Assembled by Kyle Cloutier

Table of Contents

•	Seg	ment Overview and Final Products	3 - 9
	_	Summary	4
	_	Final Sequenced SPASS (Science Planning Attitude Strategy Spreadsheet)	5
	_	Final Sequenced SMT (SSR Management Tool) Reports	6
	_	Segment Geometry	7 - 8
		• Overview	7
		Solar Geometry ORS Boresight Concerns	8
	_	Daily Science Highlights	9
•	Seg	ment Integration Planning	10 - 15
	_	Timeline Gaps & Suggested Observations	11
	_	Initial SMT (SSR Management Tool) Reports	12
	_	Waypoint Selection	13 - 14
		Options Considered (N.A.*)	13
		Waypoints Chosen	14
	_	Sequence handoff notes	15
	_	Liens on sequence development/execution	15

* N.A. = Slide present but content not available.



Segment Overview and Final Products

- Rev 11b was an outbound segment (Peri+0T17:45) in the Prime Mission during a slightly inclined orbit.
- This segment was dominated by ISS WAC Saturn Photopolarimetry mosaics (120 Phase). Other Saturn focused science in this segment included a VIMS Saturn Lightning observation and Methane Fluorescence observation, and UVIS EUV/FUV scans.
- Noteworthy out-of-discipline activities included ISS "mutual event" observations of the transit of Pandora across Atlas and the transit of Enceladus across Prometheus.
- An OpNav observation took place on DOY 198.
- This segment comprised only a single observation period and waypoint.

Final Sequenced SPASS

		-						
Request	Riders	Start (SCET)	Start (Epoch)	Duration	End	Primary	Secondary	Comments
SATURN rev 11 Segment		2005-196T23:30:00		001T23:50:00	2005-198T23:20:00			
SP_011SA_WAYPTTURN696_PRIME		2005-196T23:30:00		000T00:30:00	2005-197T00:00:00	ISS_NAC to Saturn	NEG_X to Sun	
NEW WAYPOINT		2005-197T00:00:00		002T00:30:00	2005-199T00:30:00	ISS_NAC to Saturn	NEG_X to Sun	
VIMS_011SA_LIGHTNING001_PRIME		2005-197T00:00:00		000T11:40:00	2005-197T11:40:00	ISS_NAC to Saturn	POS_Z to NSP	
ISS_011SA_1X2WPH120001_PRIME	V	2005-197T12:15:00		000T00:50:00	2005-197T13:05:00	ISS_NAC to Saturn	NEG_X to Sun	
ISS_011SA_1X2WPH120002_PRIME	V	2005-197T13:15:00		000T00:50:00	2005-197T14:05:00	ISS_NAC to Saturn	NEG_X to Sun	
ISS_011SA_1X2WPH120003_PRIME	V	2005-197T14:15:00		000T00:50:00	2005-197T15:05:00	ISS_NAC to Saturn	NEG_X to Sun	
ISS_011SA_1X2WPH120004_PRIME	V	2005-197T15:15:00		000T00:50:00	2005-197T16:05:00	ISS_NAC to Saturn	NEG_X to Sun	
ISS_011SA_1X2WPH120005_PRIME	V	2005-197T16:15:00		000T00:50:00	2005-197T17:05:00	ISS_NAC to Saturn	NEG_X to Sun	
ISS_011SA_1X2WPH120006_PRIME	V	2005-197T17:15:00		000T00:50:00	2005-197T18:05:00	ISS_NAC to Saturn	NEG_X to Sun	
								ISS Boresight to Pandora
ISS_011PA_MUTUALEVE001_PRIME		2005-197T20:00:00		000T00:35:00	2005-197T20:35:00	ISS_NAC to Pandora	NEG_X to Sun	control of secondary axis not
								ISS Boresight to Enceladus
ISS_011EN_MUTUALEVE001_PRIME		2005-197T20:35:00		000T00:40:00	2005-197T21:15:00	ISS_NAC to Enceladus	NEG_X to Sun	control of secondary axis not
UVIS_011SA_EUVFUV002_PRIME	C, V	2005-197T21:15:00		000T05:15:00	2005-198T02:30:00	UVIS_FUV to Saturn	POS_X to NSP	
VIMS_011SA_CH4FLUOR001_PRIME		2005-198T02:30:00		000T11:00:00	2005-198T13:30:00	ISS_NAC to Saturn	POS_Z to NSP	
NAV_011SK_OPNAV981_PRIME		2005-198T13:30:00		000T00:49:00	2005-198T14:19:00	ISS_NAC to Satellites	NEG_X to Sun	Starts at waypoint, ends at Earth
NAV_011EA_DLTURN981_PRIME		2005-198T14:19:00		000T00:01:00	2005-198T14:20:00	XBAND to Earth	NEG_X to Sun	
SP_011EA_G70METNON198_PRIME	C, R	2005-198T14:20:00		000T09:00:00	2005-198T23:20:00	XBAND to Earth	Rolling/SRU	

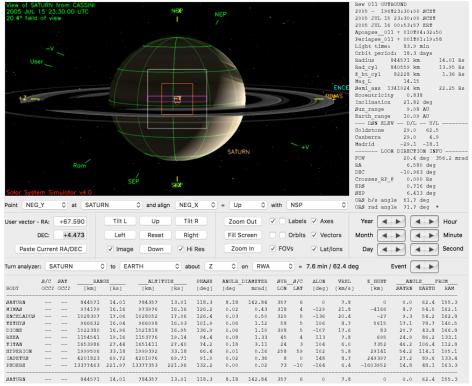
DATA VOLUME SUMMARY --- TRANSFER FRAME OVERHEAD INCLUDED (80 BITS PER 8800-BIT FRAME)

		 			OBS	ERVATIO	ON_PERI	0D					DOWNLIN	C_PASS			
						P4			P5	RECO	RDED			PLAYB	ACK		
DOWNLINK PASS NAME	Start doy <u>hh:mm</u>	End doy <u>hh:mm</u>	START (Mb)	SCI (Mb)			CPACTY (Mb)		OPNAV (Mb)	SCI (Mb)	ENGR (Mb)	TOTAL (Mb)	CPACTY (Mb)	MARGN (Mb)	NET_M (Mb)		CAROVR (Mb)
SP_011EA_G70METNON198_PRIME	198 14:20	198 23:20	0	2870	132	3002	3460	457	9	194	53	3259	3364	106	213	2%	0

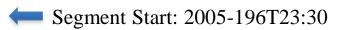
DATA VOLUME REPORT --- TRANSFER FRAME OVERHEAD NOT INCLUDED

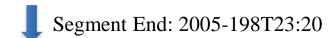
Event	Start	End	CAPS	CDA	CIRS	INMS	ISS	MAG	MIMI	RADAR	RPWS	UVIS	VIMS	PROBE	ENGR	TOTAL
	doy <u>hh:mm</u>	doy <u>hh:mm</u>	(Mb)	(Mb)	(Mb)	(Mb)	(Mb)	(Mb)	(Mb)	(Mb)	(Mb)	(Mb)	(Mb)	(Mb)	(Mb)	(Mb)
OBSERVATION_NOR OBSERVATION_OPN SP_011EA_G70METNON198_PRIME DAILY TOTAL SCIENCE	196 23:30 198 14:20	198 14:20 198 14:20 198 23:20 198 23:20		0.0 4.9	0.0 86.4	0.0 1.6	8.7 0.0	0.0 10.5	0.0 29.2	0.0 0.0	0.0 35.0	0.0 2.5	0.0 0.0	0.0 0.0 0.0 0.0	0.0	

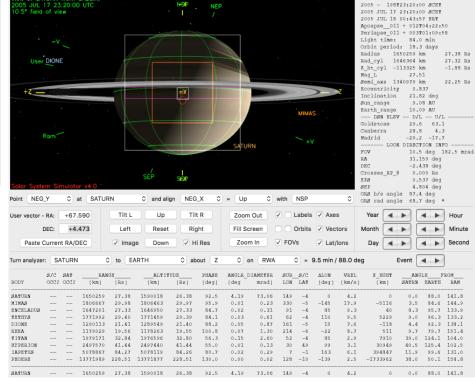
Segment Geometry



	Saturn Range	Phase Angle	Sub-S/C Lat.
Segment Start	14.01 Rs	118.3 deg	6
Segment End	27.38 Rs	92.5 deg	-4







K. Cloutier

No ORS Boresight Solar Constraints on Science Pointing.

Science Highlights only for ISS available/documented.

ISS: ISS acquires a series of photometry and polarimetry images of Saturn with the WAC near 120 degrees phase. These are part of a series that cover many phase angles to investigate the nature of the cloud and haze particles. Observations of mutual events achieve careful timings of when one moon eclipses another, allowing very accurate determination of positions.

Other science in this segment includes ISS observations of the transit of Pandora across Atlas and the transit of Enceladus across Prometheus, a VIMS Saturn Lightning observation and Methane Fluorescence observation, and UVIS EUV/FUV scans.

Segment Integration Planning

Proposed Strawman:

VIMS Lightning moved 20 hrs later, shortened from 11:00 to 3:00 (may be able to start earlier & add more time, depending on SOST d/l)

CIRS moved 5:45 earlier

VIMS CH4 moved 1:15 later

9-hour d/l assumed (13 hrs. pictured)

Questions

K. Cloutier

What is real SOST d/l?

CIRS OK w/ move earlier?

What to do with UVIS Dione?

Can OpNav use 198T13:30 to 198T13:55? -

Observation	Start Time	Dur	End Time	Data Vol (Mb)
VIMS Lightning	197T01:30	3:00	197T04:30	435
CIRS Far-IR Map	197T04:30	22:00	198T02:30	317
VIMS CH4 Fluoresence	198T02:30	11:00	198T13:30	908
Downlink & CIRS Cal	198T14:20	9:00	198T23:20	87

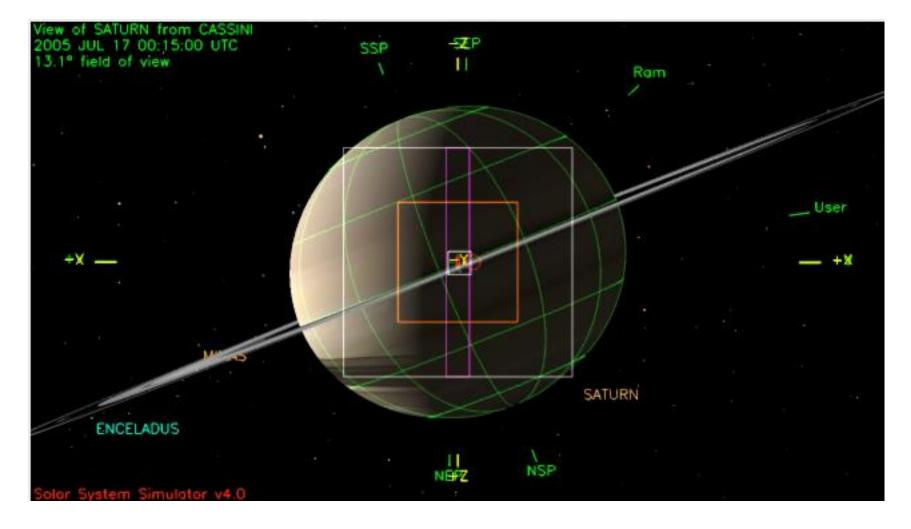
added	OpNav Window	198T13:30	0:50	198T14:20

Beginning of Integration:

	Start	End	Volume	5%	ENG+	HK SCIEN	CE TOTAL	MARGIN							
Playback	doy hh:mm	doy hh:mm	(Mb)	(Mb)	(Mb)	(Mb)	(Mb)	(Mb)							
Gold_99k***	198 14:05	198 23:30	3427	171	212	5506	5717	-2461							
	Start	End	CAPS	CDA	CIRS	INMS	ISS MAG	MIMI	RADAR	RPWS	UVIS	VIMS	ENG SC	CIENC	TOTAL
Event	Start doy hh:mm		CAPS (Mb)	CDA (Mb)	CIRS (Mb)		ISS MAG Mb) (Mb)	MIMI (Mb)	RADAR (Mb)	RPWS (Mb)	UVIS (Mb)	VIMS (Mb)	ENG SC	(Mb)	TOTAL (Mb)
Event -															
	doy hh:mm			(Mb)	(Mb)	(Mb) ((Mb)	(Mb)	(Mb)	(Mb)		(Mb)	(Mb)	

No Waypoint Selection Info Available.

Waypoint 1 (2005-197T00:00 - 199T00:30): NAC to Saturn, NEG_X to Sun



Saturn Rev 11 Outbound Open Issues

- Pointing Issues
 - OPNAV secondary axis may not be compatible with choice of primary axis.
- Data Volume Issues
 - None
- CIMS Issues
 - None
- Power Issues
 - None
- Flight Rule/Mission Planning Guideline and Constraint Issues
 - None
- Other Issues
 - None